ROAD WIDENING, SIDEWALK, AND STORMWATER IMPROVEMENTS CAPE GIRARDEAU, MO

Year: 2014-2023

Client: City of Cape Girardeau

Phone: (573) 339-6300

Contact: David Whitaker, P.E. **Project Manager** 44 North Lorimier

Cape Girardeau, MO 63701

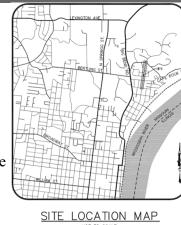
Project Overview

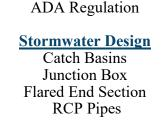
The City of Cape Girardeau is widening N Main Street from Roberts Street to Cape Rock Drive. The City will be doing a full depth removal and replacement, while adding additional width to the road, sidewalks, and Curb & Gutter. The City will also be upgrading and improving the stormwater infrastructure in the area.

BFA's Scope of Work for this project includes surveying/field work, easement documentation, and plan design. BFA has also coordinated with sub consultants for the geotechnical investigation and retaining wall design. Public meetings were attended to present schematic designs and answer questions. SHPO clearance was also obtained from DNR.

> 'A' inta wall

+ Pro





Sidewalk Design 6 ft wide

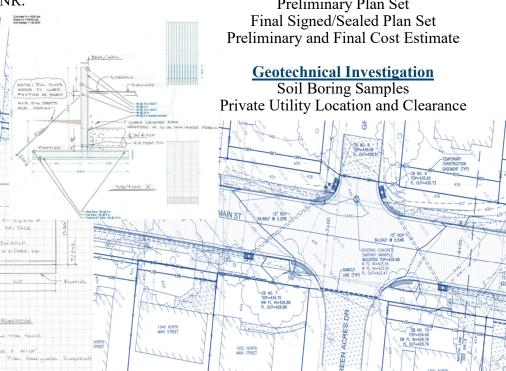


Survey

Temporary Construction Easement Exhibits **Temporary Construction Easement Document** Topographic Survey Boundary Survey

Design Plans

Schematic Plans Preliminary Plan Set Final Signed/Sealed Plan Set



Road Widening, Sidewalk, and Stormwater Improvements